BYLA	w No	D. 308	S

REGIONAL DISTRICT OF OKANAGAN-SIMILKAMEEN

BYLAW NO. 3089, 2025

A Bylaw to amend the Electoral Area "A", "D" & "F" Official Community Plan Bylaws

The REGIONAL BOARD of the Regional District of Okanagan-Similkameen in open meeting assembled, ENACTS as follows:

- 1. This Bylaw may be cited for all purposes as the "Electoral Area Official Community Plan Amendment Bylaw No. 3089, 2025."
- 2. The Electoral Area "A" Official Community Plan (OCP) Bylaw No. 2905, 2021, is amended by:
 - i) replacing Section 12.3.4(g) under Section 12.3 (Policies General Commercial) in its entirety with the following:
 - g) meets any Watercourse Development Permit Area or Environmentally Sensitive Development Permit Area requirements; and
 - ii) replacing Section 12.4.4(g) under Section 12.4 (Policies Tourist Commercial) in its entirety with the following:
 - g) meets any Watercourse Development Permit Area or Environmentally Sensitive Development Permit Area requirements; and
 - iii) deleting the second and third sentences under the sixth paragraph of Section 17.1 under Section 17.0 (Background Hazard Lands) in its entirety.
- 3. The Official Community Plan Bylaw Map, being Schedule 'B' of the Electoral Area "A" Official Community Plan Bylaw No. 2905, 2021, is amended by changing the land use designation of the land described as:
 - i) Lot A, Plan EPP23874, District Lot 2709, SDYD (105 Sasquatch Trail), and shown shaded yellow on Schedule 'A', which forms part of this Bylaw, from Small Holdings (SH) to Parks, Recreation and Trails (PR).

- 4. Map Schedules 'B' through 'l', inclusive, of the Electoral Area "A" Official Community Plan Bylaw No. 2905, 2021, are amended by adjusting the boundary for the Town of Osoyoos to include the following parcels:
 - i) Lot 1, Plan KAP3027, District Lot 43, SDYD, Except Plan 26614 34660 H95, Manufactured Home Reg.# 12810 (4295 Highway 3);
 - ii) Lot A, Plan KAP34660, District Lot 43, SDYD (4303 Highway 3); and
 - iii) Lot 1, Plan EPP128166, District Lot 2450s, SDYD (9425 87th Street);
 - iv) Lot A, Plan KAP22765, District Lot 2450s, SDYD, Portion L 509 (9211 87th Street);
 - v) Lot B, Plan KAP29887, District Lot 2450s, SDYD (9215 87th Street);
 - vi) Lot A, Plan Kap29887, District Lot 2450s, SDYD (9223 87th Street);
 - vii) Lot 1, Plan KAP4838, District Lot 2450s, SDYD, Portion L 509 (9227 87th Street).
- 5. The Environmentally Sensitive Development Permit Area Map, being Schedule 'H' of the Electoral Area "A" Official Community Plan Bylaw No. 2905, 2021, is amended by removing the land described as Lot A, Plan EPP23874, District Lot 2709, SDYD (105 Sasquatch Trail) from the Environmentally Sensitive Development Permit Area designation.
- 6. The Official Community Plan Bylaw Map, being Schedule 'B' of the Electoral Area "D" Official Community Plan Bylaw No. 2603, 2013, is amended by changing the land use designation of the land described as:
 - i) Parcel B, Plan KAP1385A, District Lot 10, SDYD, and shown shaded yellow on Schedule 'B', which forms part of this Bylaw, from Low Density Residential (LR) to Parks, Recreation and Trails (PR);
 - ii) an approximately 433 m² of the land described as Lot 2, Block 1, Plan KAP1280, District Lot 374, SDYD, and shown shaded yellow on Schedule 'C', which forms part of this Bylaw, from Low Density Residential (LR) to Parks, Recreation and Trails (PR);
 - iii) Lots 6 & 7, Block 6, Plan KAP1280, District Lot 374, SDYD, and shown shaded yellow on Schedule 'D', which forms part of this Bylaw, from Low Density Residential (LR) to Parks, Recreation and Trails (PR); and
 - iv) an approximately 200 m² of the land described as Parcel A, Block 1, Plan KAP6596B, District Lot 374, SDYD, Portion Lots 3-4, Plan KAP1280, (DD140727F), and shown shaded yellow on Schedule 'E', which forms part of this Bylaw, from Parks, Recreation and Trails (PR) to Low Density Residential (LR).
- 7. The Official Community Plan Bylaw Map, being Schedule 'B' of the Electoral Area "F" Official Community Plan Bylaw No. 2790, 2018, is amended by changing the land use designation of the land described as:

- i) an approximately 6.9 ha part of the land shown shaded yellow on Schedule 'H', which forms part of this Bylaw, from Commercial Tourist (CT) to Parks, Recreation and Trails (PR); and
- ii) an approximately 4.9 ha part of the land shown shaded purple on Schedule 'H', which forms part of this Bylaw, from Small Holdings (SH) to Parks, Recreation and Trails (PR).

READ A FIRST AND SECOND	TIME this	day of	, 2025.	
PUBLIC HEARING held on thi	s day of	·	2025.	Þ.
READ A THIRD TIME this	day of	, 2025		
ADOPTED this this da	y of	, 2025.		
Board Chair		Corpo	orate Officer	

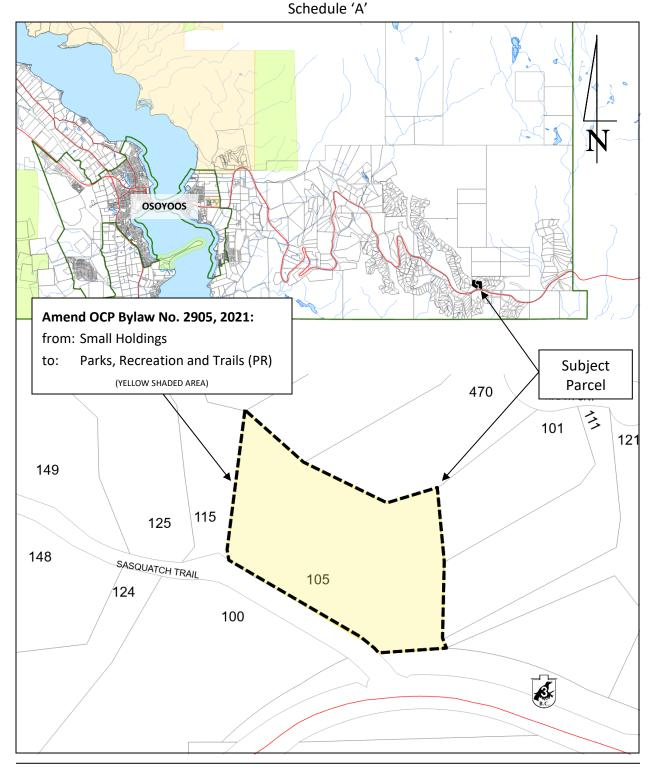
101 Martin St, Penticton, BC, V2A-5J9

Tel: 250-492-0237 Email: info@rdos.bc.ca



Amendment Bylaw No. 3089, 2025

File No. X2024.013-ZONE



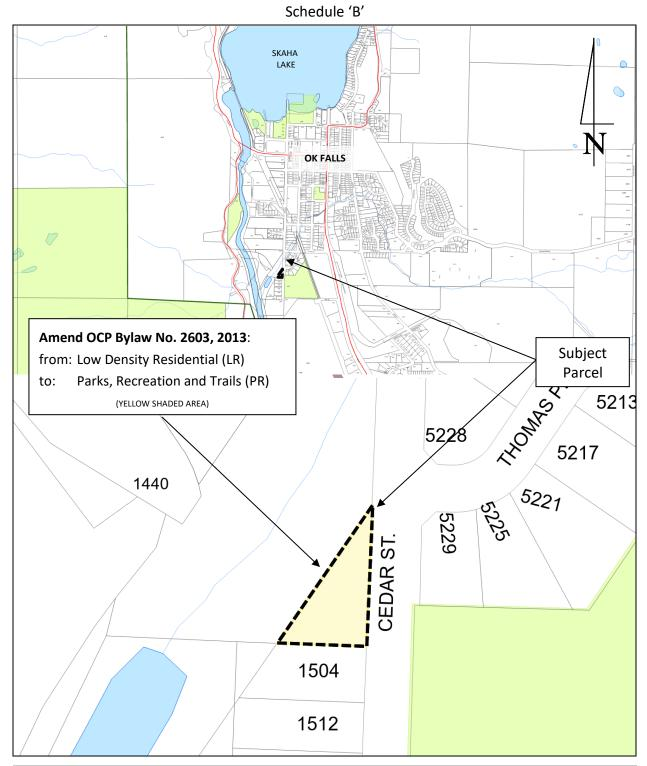
101 Martin St, Penticton, BC, V2A-5J9

Tel: 250-492-0237 Email: info@rdos.bc.ca



Amendment Bylaw No. 3089, 2025

File No. X2024.013-ZONE



101 Martin St, Penticton, BC, V2A-5J9

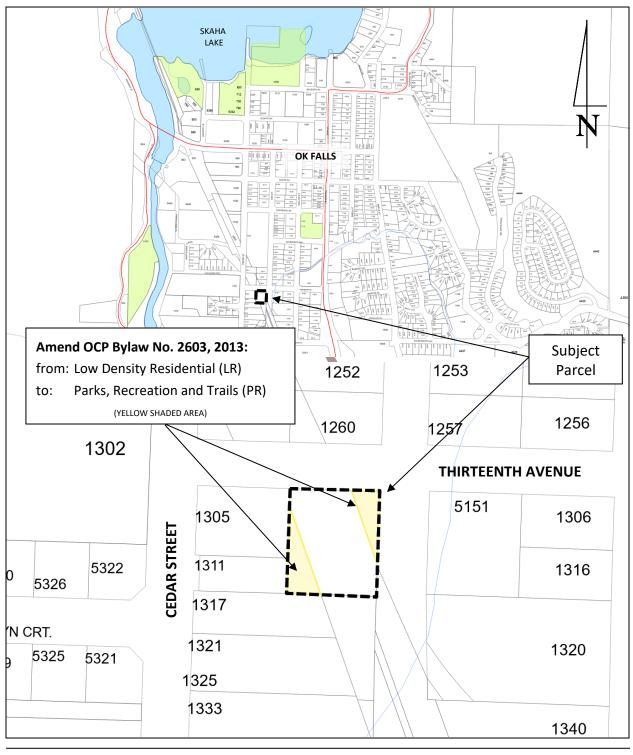
Tel: 250-492-0237 Email: <u>info@rdos.bc.ca</u>



Amendment Bylaw No. 3089, 2025

File No. X2024.013-ZONE

Schedule 'C'



101 Martin St, Penticton, BC, V2A-5J9

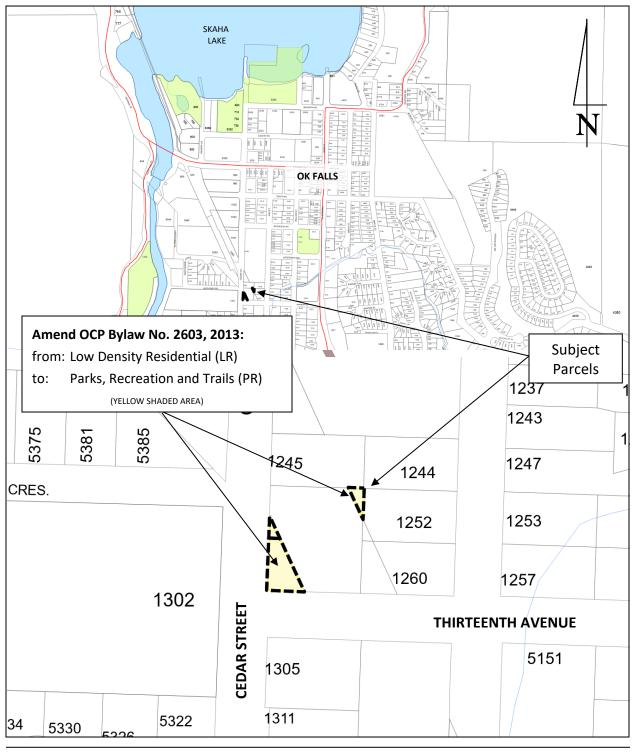
Tel: 250-492-0237 Email: info@rdos.bc.ca



Amendment Bylaw No. 3089, 2025

File No. X2024.013-ZONE

Schedule 'D'



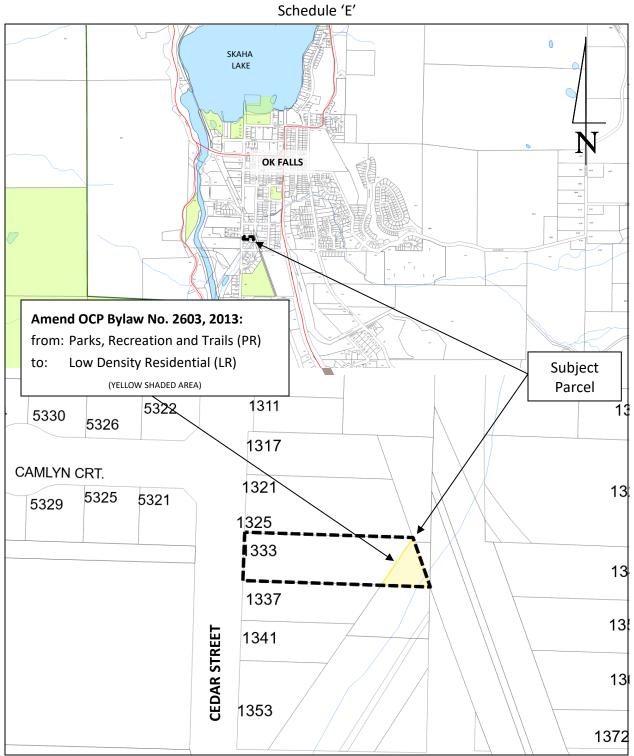
101 Martin St, Penticton, BC, V2A-5J9

Tel: 250-492-0237 Email: <u>info@rdos.bc.ca</u>



Amendment Bylaw No. 3089, 2025

File No. X2024.013-ZONE



101 Martin St, Penticton, BC, V2A-5J9

Tel: 250-492-0237 Email: info@rdos.bc.ca



Amendment Bylaw No. 3089, 2025

File No. X2024.013-ZONE

