

# TEMPORARY USE PERMIT

FILE NO.: E2021.021-TUP

#### **GENERAL CONDITIONS**

- 1. This Temporary Use Permit is issued subject to compliance with all of the bylaws of the Regional District of Okanagan-Similkameen applicable thereto, except as specifically varied or supplemented by this Permit.
- 2. The land described shall be developed strictly in accordance with the terms and conditions of this Permit, and any plans and specifications attached to this Permit which shall form a part thereof.
- 3. Where there is a conflict between the text of the permit and permit drawings or figures, the drawings or figures shall govern the matter.
- 4. This Temporary Use Permit is not a Building Permit.

#### APPLICABILITY

5. This Temporary Use Permit applies to, and only to, those lands, including any and all buildings, structures and other development thereon, within the Regional District as shown on Schedules 'A', 'B', 'C', and 'D' and described below:

Legal Description:	Lot 3, Plan KAP12051, District Lot 211, SDYD	
Civic Address:	4785 Mill Road	
Parcel Identifier (PID):	009-467-921	Folio: E-02293.005

#### **TEMPORARY USE**

6. In accordance with Section 22.0 of the Electoral Area "E" Official Community Plan Bylaw No. 2458, 2008, the land specified in Section 5 may be used for "vacation rental" use as defined in the Electoral Area "E" Zoning Bylaw No. 2459, 2008 section 4.0, being the use of a residential dwelling unit for the accommodation of paying guests occupying the dwelling unit for a period of less than 30 days.

#### CONDITIONS OF TEMPORARY USE

7. The vacation rental use of the land is subject to the following conditions:

- a) the vacation rental use shall occur only between May 1<sup>st</sup> and June 30<sup>th</sup> and between September 1<sup>st</sup> and December 31<sup>st</sup>;
- b) the following information must be posted within the dwelling unit while the vacation rental use is occurring:
  - i) the location of property lines by way of a map;
  - ii) a copy of the Regional District's Electoral Area "E" Noise Regulation and Prohibition Bylaw;
  - iii) measures to address water conservation;
  - iv) instructions on the use of appliances that could cause fires, and for evacuation of the building in the event of fire;
  - v) instructions on the storage and management of garbage;
  - vi) instructions on septic system care; and
  - vii) instructions on the control of pets (if pets are permitted by the operator) in accordance with the Regional District's Animal Control Bylaw.
- c) the maximum number of bedrooms that may be occupied by paying guests shall be four (4);
- d) the number of paying guests that may be accommodated at any time shall not exceed eight (8);
- e) a minimum of four (4) on-site vehicle parking spaces shall be provided for paying guests;
- f) camping and the use of recreational vehicles, accessory buildings and accessory structures on the property for vacation rental occupancy are not permitted; and
- g) current telephone contact information for a site manager or the property owner, updated from time to time as necessary, as well as a copy of this Temporary Use Permit shall be provided to the owner of each property situated within 100 metres of the land and to each occupant of such property if the occupier is not the owner.

#### **COVENANT REQUIREMENTS**

8. Not applicable.

#### SECURITY REQUIREMENTS

9. Not applicable.

#### **EXPIRY OF PERMIT**

10. This Permit shall expire on December 31, 2022.



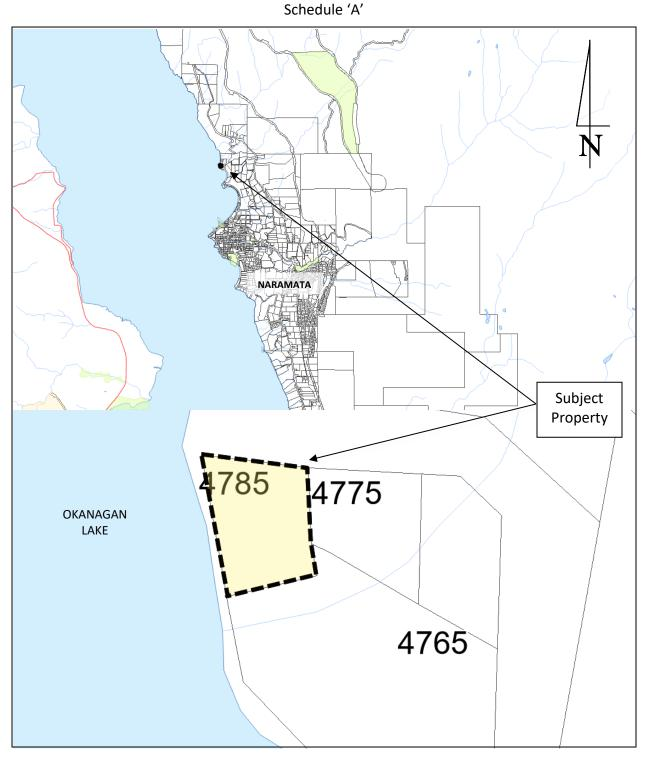
B. Newell, Chief Administrative Officer

101 Martin St, Penticton, BC, V2A-5J9 Telephone: 250-492-0237 Email: <u>planning@rdos.bc.ca</u>



Temporary Use Permit

File No. E2021.021-TUP



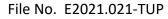
101 Martin St, Penticton, BC, V2A-5J9 Telephone: 250-492-0237 Email: planning@rdos.bc.ca

**Temporary Use Permit** 

High Resolution 60cm Imagery

30cm Resolution Metadata







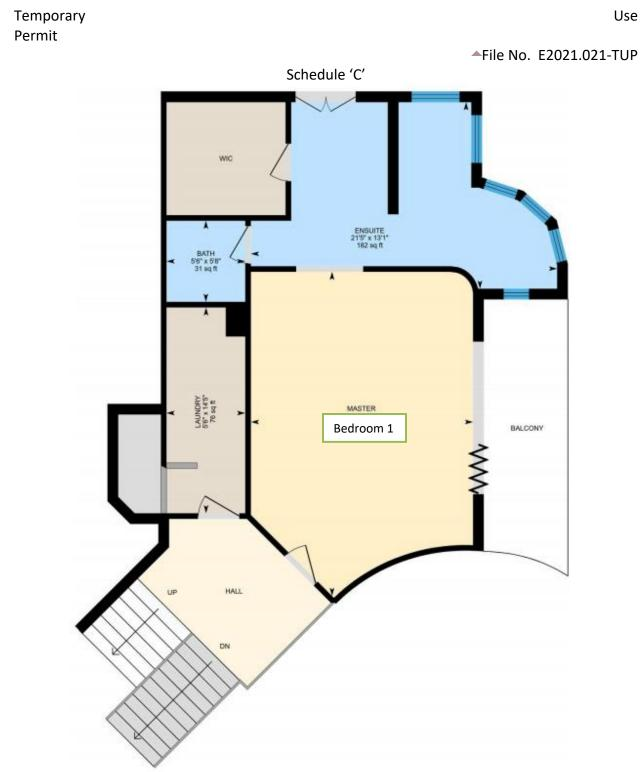
Esri Community Maps Contributors, Esri Canada, Esri, HERE, Garmin, INCREMENT P, METUNASA, USGS, EPA, US Census Bureau, USDA, NRCan, Parks Canada, RD Okanagan-Similkameen, RDOS, Maxar

Temporary Use Permit No. E2021.021-TUP

**DRAFT VERSION – 2021-08-26** 

101 Martin St, Penticton, BC, V2A-5J9 Telephone: 250-492-0237 Email: planning@rdos.bc.ca





Use

101 Martin St, Penticton, BC, V2A-5J9 Telephone: 250-492-0237 Email: <u>planning@rdos.bc.ca</u>



