

Development Variance Permit

FILE NO.: E2024.016-DVP

Owner:

Agent:

GENERAL CONDITIONS

- 1. This Development Variance Permit is issued subject to compliance with all of the bylaws of the Regional District of Okanagan-Similkameen applicable thereto, except as specifically varied or supplemented by this Permit.
- 2. The land described shall be developed strictly in accordance with the terms and conditions and provisions of this Permit, and any plans and specifications attached to this Permit that shall form a part thereof.
- 3. Where there is a conflict between the text of the permit and permit drawings or figures, the drawings or figures shall govern the matter.
- 4. This Development Variance Permit is not a Building Permit.

APPLICABILITY

5. This Development Variance Permit is substantially in accordance with Schedules 'A', 'B', 'C' and 'D', and applies to and only to those lands within the Regional District described below, and any and all buildings, structures and other development thereon:

Legal Description:	Lot A, Plan EPP133220, District Lot 212 & 391, SDYD	
Civic Address:	6857 Indian Rock Road	
Parcel Identifier (PID):	032-086-865	Folio: E-02329.037

CONDITIONS OF DEVELOPMENT

- 6. The land specified in Section 5 may be developed in accordance with the following variances to the Okanagan Valley Zoning Bylaw No. 2800, 2022, in the Regional District of Okanagan-Similkameen:
 - a) the maximum height of a retaining wall in a required setback for an interior side parcel line, as prescribed in Section 6.13.4(a), is varied:
 - i) from: 1.2 metres

- to: 2.8 metres to the outermost projection as shown on Schedule 'B'.
- b) the maximum height of a fence to the rear of a front parcel line setback, as prescribed in Section 6.4.1, is varied:
 - i) from: 1.8 metres
 - to: 6.2 metres to the outermost projection as shown on Schedule 'B'
- c) the maximum combined height of a fence and a retaining wall, in the case of a fence constructed on top of a retaining wall at or within 1.2m of a parcel line, as prescribed in Section 6.4.1(c), is varied:
 - i) from: 1.8 metres
 - to: 4.5 metres to the outermost projection as shown on Schedule 'B'.

COVENANT REQUIREMENTS

7. Not Applicable

SECURITY REQUIREMENTS

8. Not applicable

EXPIRY OF PERMIT

- 9. The development shall be carried out according to the following schedule:
 - a) In accordance with Section 504 of the *Local Government Act* and subject to the terms of the permit, if the holder of this permit does not substantially start any construction with respect to which the permit was issued within two (2) years after the date it was issued, the permit lapses.
 - b) Lapsed permits cannot be renewed; however, an application for a new development permit can be submitted.

Authorising resolution passed by the Regional Board on _____, 2024.

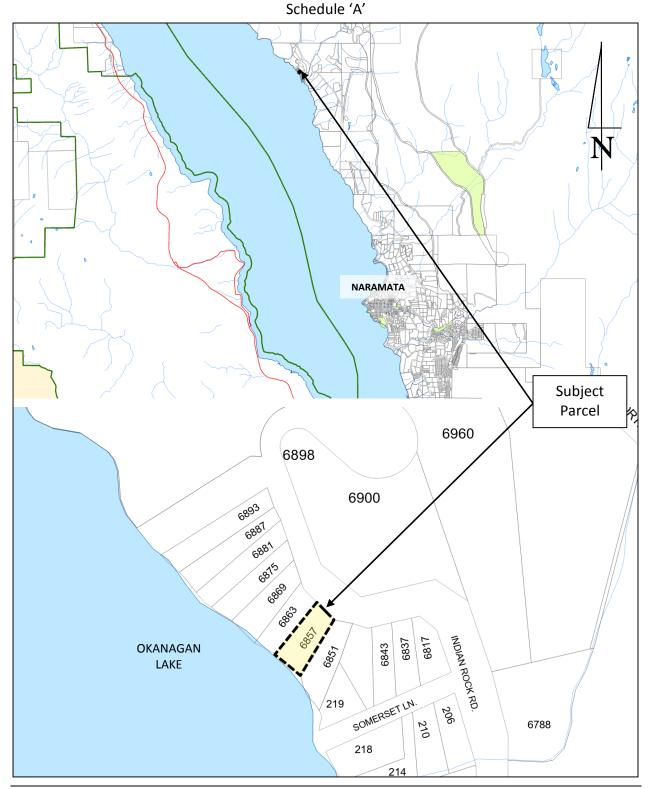
J. Zaffino, Chief Administrative Officer

101 Martin St, Penticton, BC, V2A-5J9 Tel: 250-492-0237 Email: <u>planning@rdos.bc.ca</u>



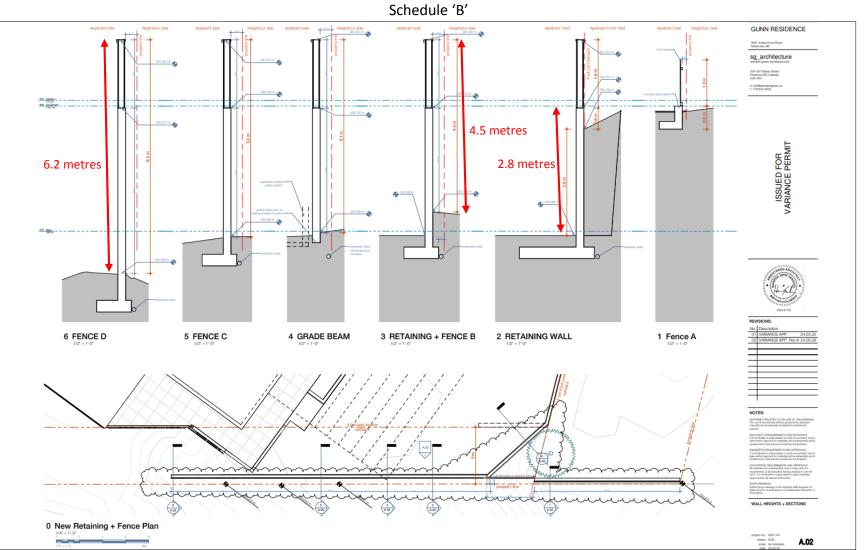
Development Variance Permit

File No. E2024.016-DVP



101 Martin St, Penticton, BC, V2A-5J9 Telephone: 250-492-0237 Email: <u>info@rdos.bc.ca</u>

Development Variance Permit



File No. E2024.016-DVP



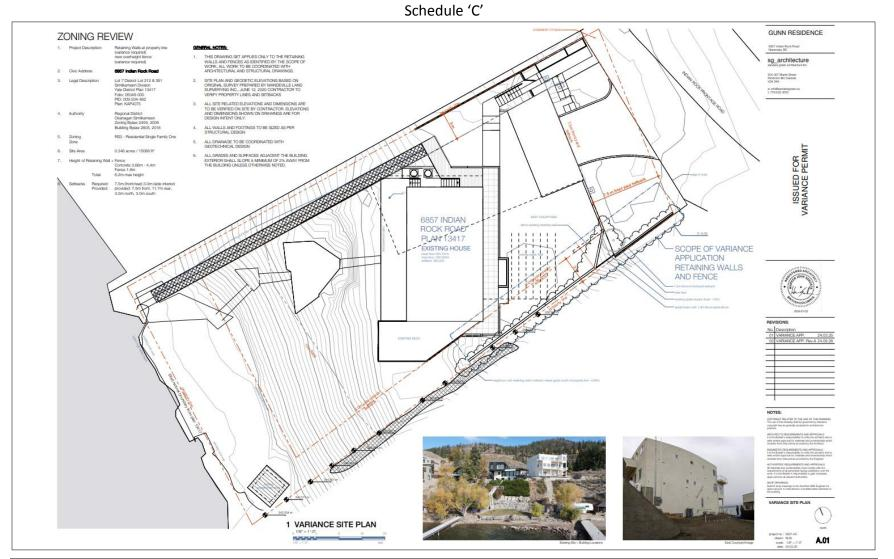
Development Variance Permit No. E2024.016–DVP Page 4 of 6

101 Martin St, Penticton, BC, V2A-5J9 Telephone: 250-492-0237 Email: info@rdos.bc.ca



File No. E2024.016-DVP

Development Variance Permit

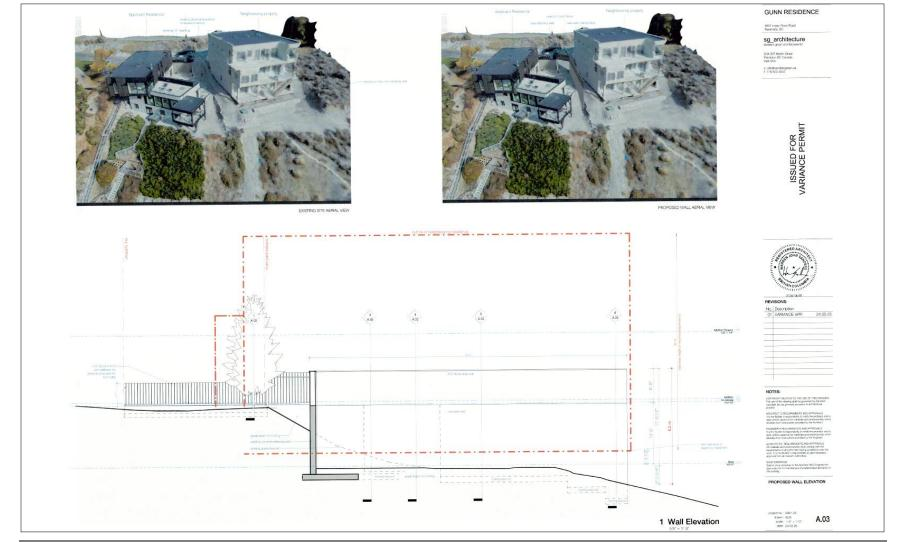


Development Variance Permit No. E2024.016–DVP Page 5 of 6

101 Martin St, Penticton, BC, V2A-5J9 Telephone: 250-492-0237 Email: <u>info@rdos.bc.ca</u>

Development Variance Permit

Schedule 'D'



File No. E2024.016-DVP

Development Variance Permit No. E2024.016–DVP Page 6 of 6

